

Mixed Environment Transport External Expert Team (METEET) Training on Integrated Planning of Inland Waterways Transport Projects

The Austrian example project: Danube east of Vienna

Based on slides, kindly provided by viadonau

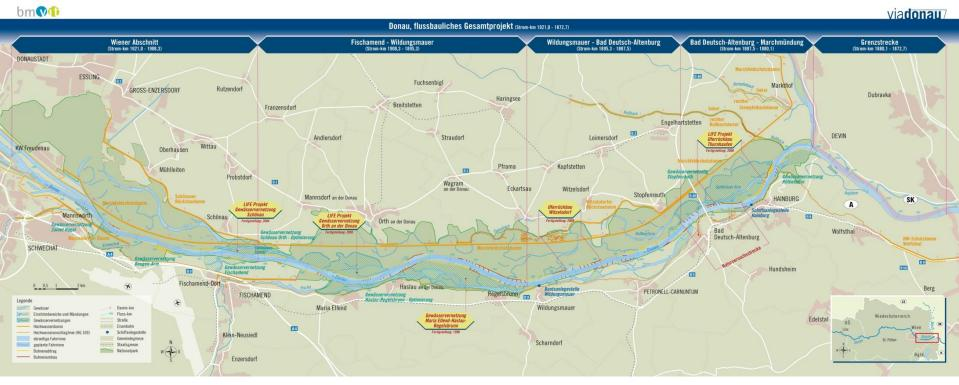
Georg Rast

Budapest, November 12, 2019



This project has received funding from the European Union's CEF under the Grant Agreement No. MOVE/B4/SUB/2015-426/CEF/PSA/SI2.719921

Danube East of Vienna



Approx. 48 km long From: Freudenau Power Plant (River-km 1.921,0) To: Austrian-Slovak border (River-km 1.872,7) Height difference: approx. 18 m (40 cm/km) Fluctuations in water levels: up to 7 m







River Danube: a multifunctional, multi-use system



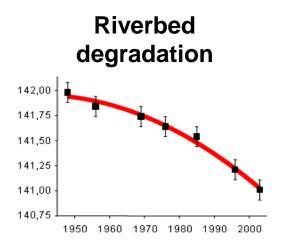
Hydropower, waterway transport, forestry, recreation, fishing, nature conservation, ecosystem services, flood management, agriculture, drinking water,...

© via donau





Deficits & objectives Danube East of Vienna



decoupling of river and floodplains, falling groundwater levels

→ Stabilization of water levels

Heavily regulated river in National Park area



habitats of typical local flora and fauna are at risk

 Improvement of environmental conditions

Inadequate fairway depths



limited competitiveness of inland waterway transport

 Improvement of fairway conditions / optimized waterway infrastructure

High diversity of objectives interdisciplinary approach, stakeholder participation





Integrative approach of viadonau

... in respect of "environment / water protection"

- Understanding the Danube as a **transport corridor and a lifeline** with a sensitive eco-system.
- Integrative planning of waterway projects. Finding synergies by involving environmental experts and stakeholders. (e.g. TEN-T projects on Danube east of Vienna)
- Realization of restoration projects in respect to WFD.
 (e.g. LIFE projects in Wachau valley and east of Vienna)
- Considering environmental aspects in maintenance.
 (e.g. sediment management east of Vienna to counteract river bed degradation, respecting closed seasons)
- Ecological improvement is a clear project objective -> no compensation needed!



Examples of mitigation measures (1)

Low water regulation

Low water regulation (groynes, longitudinal training dykes) traditionally concentrate water in the navigation channel during low water period to achieve a minimum fairway depth

But groynes can be re-designed to do more

- Fulfil other goals like initiating erosion processes along the river bank (downstream faced, declinating groynes)
- Creation of new structures on poorly structured river banks (detached groyn)



© via donau



Examples of mitigation measures (2)

Breaking of the waves

Especially fast passenger ships are responsible for high dynamic stress caused by wave impact, which causes danger for juvenile fish

Re-connection / creation of side arms as additional, wave-protected habitats







General measures to achieve a Good Ecological Status - focused on fish fauna

- construction of gravel banks (of dredged material by maintainance)
- River bank restoration (removal of bank reinforcement of Danube regulation)
- reconnection of side arms (only in free flowing sections)



 \Rightarrow juvenile fish

 \Rightarrow juvenile fish



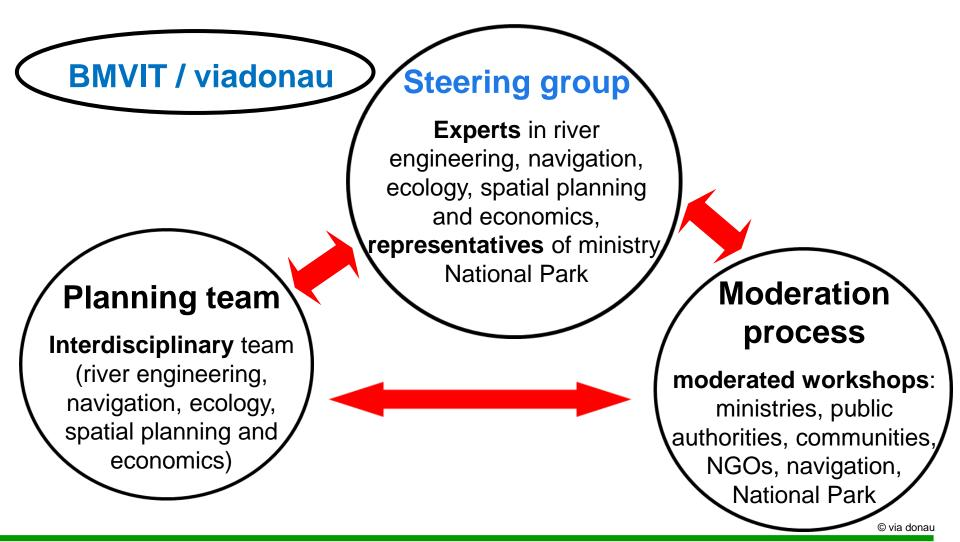
⇒Rheophile fish coenosis
⇒Hibernation habitat
⇒Species and biomass

© via donau



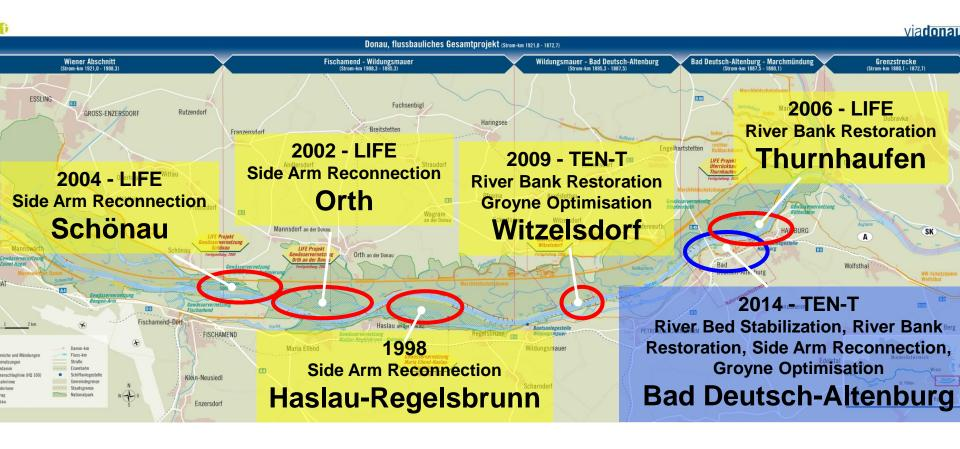


Structure and actors in integrated planning process



icpdr iksd

Pilot projects east of Vienna

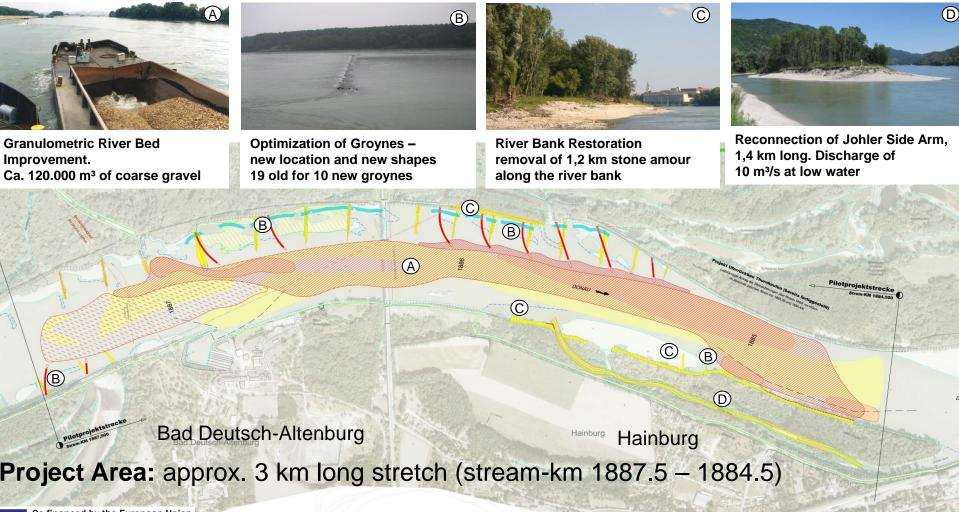


© via donau





Pilot-project Bad Deutsch-Altenburg



Co-financed by the European Union Trans-European Transport Network (TEN-T)

© via donau





Integrative monitoring programme

Abiotic Monitoring	Intregrative approach	Biotic Monitoring
A1 Hydrology and Hydraulics	Interaction	B1 Ecological Functions and Processes
A2 Hydrology and Hydraulics - Groundwater		B2 Landscape Dynamics
A3 Sediment Budget and Transport		B3 Habitat Diversity
A4 Morphodynamics		B4 Biodiversity / Bioindication
A5 Navigation		

© via donau





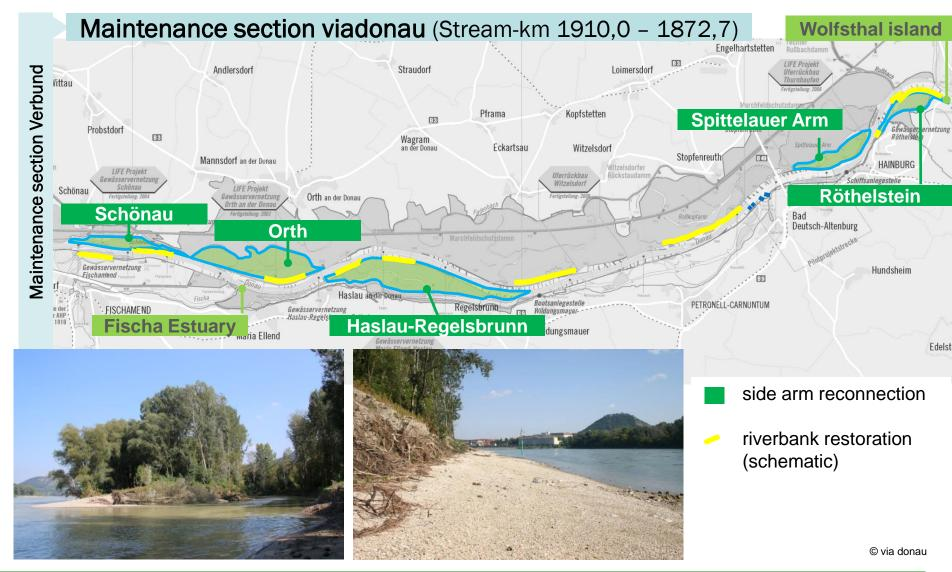
First results

- Granulometric riverbed stabilisation is technically feasible within strict quality requirements. It is now "state of the art".
- Overrun tests confirmed compatibility with navigation (propulsion).
- Contribution of coarser gravel to riverbed stability was over-estimated by numerical and physical models.
- Groynes have a significant influence on the river bed.
- New habitats established after short periods of higher flows and were populated almost immediately.





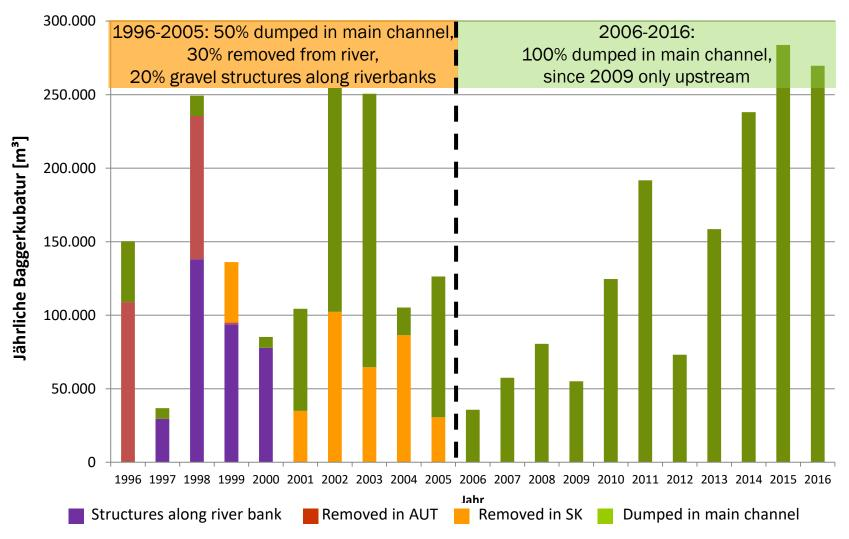
Planned restoration works on sidearms & riverbanks







Sediment management with dredged gravel

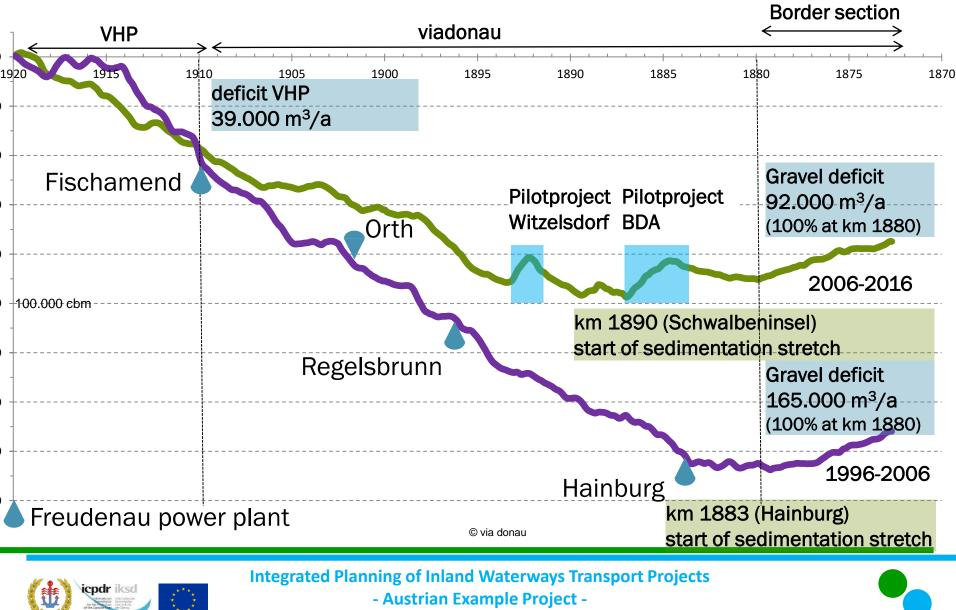


© via donau





Bedload (gravel) deficit from 1996-2016



Budapest, 12th of November 2019

The way forward

Current analysis show

... that the pilot projects, together with the fairway maintenance have significantly reduced river bed degradation between 2010 and 2015

... most of the fairway maintenance work is concentrated on a handful spots

Solid foundation for future works

- Practical experiences from implementing 6 pilot projects
- Practical experiences of "small-scale sediment management" within fairway maintenance since 2008 (excavated gravel is transported upstream)
- New developments in waterway management (WAMS) and traffic management (DoRIS Services)
- Results of the pilot phase have been incorporated in the implementation of the measures for the Danube east of Vienna





Integrated Engineering Project

Lessons learned:

From one large-scale project towards a catalogue of measures

• The **implementation strategy** was adopted:

From a large- scale project ("General Project 2006") towards adapted maintenance and smaller optimization projects.

- \rightarrow Catalogue of measures for the Danube East of Vienna
- → Stakeholder involvement was valuable and re-started in 2017
- Recently published River Management Vision with the three pillars:
 - Improving waterway infrastructure
 - Stabilisation of water levels at low and mean discharge
 - Improving habitat conditions





Mixed Environment Transport External Expert Team (METEET) Training on Integrated Planning of Inland Waterways Transport Projects

Budapest, 12th of November 2019

Thank you for your kind attention

Georg Rast

special thanks to Robert Tögel, viadonau



This project has received funding from the European Union's CEF under the Grant Agreement No. MOVE/B4/SUB/2015-426/CEF/PSA/SI2.719921